

CONQUEST[™] 100

UNLOCK A WORLD OF SUBSURFACE INFORMATION WITH ONE QUICK SCAN



Conquest 100 is a light, portable device that provides a fast, non-invasive method to gain accurate insights of objects below the surface, even on a curved surface or column



Applications

Locate rebar, post-tension cables, metallic and non-metallic conduits embedded in concrete.

Create detailed scans of concrete floors, decks, columns, walls and ceilings to detect embedded objects before cutting or coring.

Detect voids beneath slab-on-grade.

Locate and map current carrying wires using Power Cable Detector (PCD) technology.

Conquest 100 reduces risk by detecting rebar, post-tension cables, metallic and non-metallic conduits as well as current-carrying wires embedded in concrete. Once your scan is complete, Conquest 100 connects to your mobile device, allowing you to email information directly from the field. Back in the office view your data and make client-ready reports in minutes.



On-site Reports

Produce instant reports from your unit. Include screen captures and line/ grid/coring/depth information. Connect to your mobile and email detailed results directly from the field

CONQUEST[™]100

Get rapid, reliable results and reduce the need for destructive testing

High resolution touchscreen

Allows you to see targets clearly. Multi-language Menus

Swappable Li-Ion battery

Minimize downtime with long lasting swappable batteries



Power cable detector (PCD)

Ensures safety by locating currentcarrying cables in the area



Screen capture function

Transfer reports wirelessly via smart phone



Lightweight sensor head

Enables easy scanning of walls and ceilings





Accessories

Long reach resizable handle: increase comfort by allowing operator to stand upright

Carrying harness: comfortably support the Display Unit, while keeping hands free for other tasks

Extra battery pack: work long hours without interruption

Desktop charger: convenient option for charging batteries

Additional sensor head cable: various lengths available to suit your application

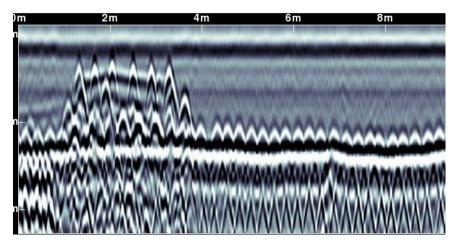
Weight 3.26 kg (Battery = Power Cable Detector Locates (LineScal	Unit : 14 cm (6 × 9 × 9 in)	Sensor Head	
Weight 3.26 kg (Battery = Power Cable Detector Locates (LineScal	: 1/1 cm (6 x 0 x 0 in)		Transport case
Power Cable Detector Locates (LineScal	. 14 011 (0 , 2 , 2 111)	19 × 3 × 15 cm (7 × 5 × 6 in)	83 × 44 × 26 cm (33 × 17 × 10 in)
LineScar	7.2 lb) : 0.48 kg (1 lb)	1.0 kg (2.2 lb)	21 kg (46 lb)
	Locates current at 50 Hz & 60 Hz		
	LineScan: max line length 50 m (150 ft) GridScan: 60 × 60 cm (2 × 2 ft), 60 × 120 cm (2 × 4 ft), 120 × 120 cm (4 × 4ft) Enhanced: 240 × 240cm (8ft × 8ft), 240 × 60cm (2ft × 8ft)		
Hata Eynort Format	PNG graphics image files, PDF mini reports via e-mail through Wi-Fi Enhanced: Project (gpz) digital data file		
Data Quality DynaQ - Enhancement	DynaQ – Dynamic Auto Stacking Spatial Filtering		
View Depth User-def	User-defined: 30 cm - 91 cm (12 in - 36 in)		
GPR Trigger 2 Wheel I			

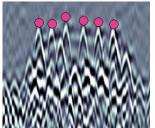
Conquest 100
Enhanced
provides access
to digital data
for advanced
processing,
analysis and
reporting

Conquest 100 Enhanced option includes:


- Display Unit upgrade package
- EKKO_Project software

Line Scan: Line Scan reconnaissance surveys provide a real-time assessment of targets embedded in concrete. Pinpoint targets with the backup arrow.



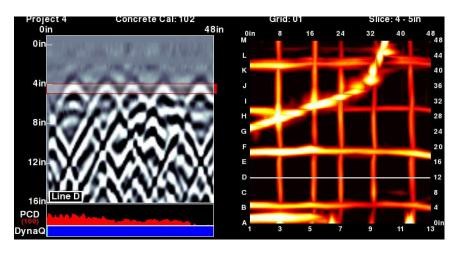



Classify targets in real time with color-coded field interpretations by simply touching the screen




Display position and depth of targets with the touch of a finger

Grid Scan Mode: Grid Scan detailed mapping generates on-site 3D images to better visualize embedded objects. Multiple grid sizes available.



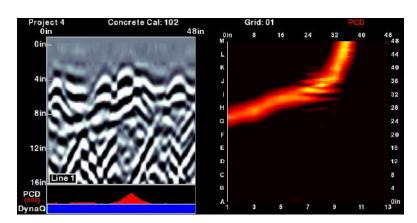


Decide exactly where to drill in the grid with the drill locator with variable drill bit diameters



Classify targets with field interpretations

Power Cable Detector (PCD)



Power cables embedded in concrete pose an immediate risk when construction work needs to be done.

PCD augments GPR imaging with the ability to detect current-carrying utility lines.

Locate and differentiate these hazardous utilities from other structural elements.

EKKO_Project

Use EKKO_Project software to easily organize and display data exported from the Conquest 100 Enhanced system. Quickly visualize your data, extract valuable insights and produce superior deliverables for your clients.



Locate

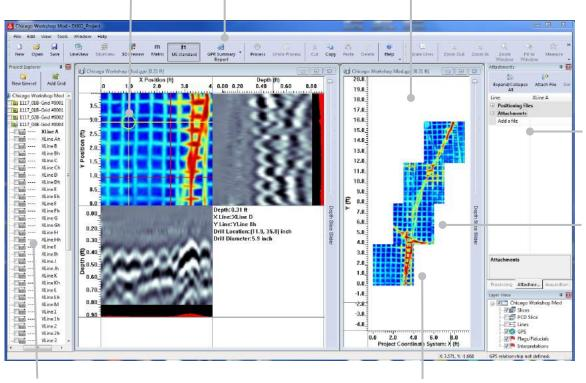
where to position cores

Generate

impressive reports containing data images, photos, and text

Display

GPR lines and grids and save them as graphic image files



Organize

and rename your lines and grids easily

Connect

your grids together to see the big picture

Sensors & Software Inc.

1040 Stacey Court Mississauga, ON Canada L4W 2X8 +1 905 624 8909 +1 800 267 6013

sales@sensoft.ca www.sensoft.ca

Conquest is a trademark of Sensors & Software

Attach

photos and other files directly to the data

Slice

through multiple grids simultaneously to reveal targets

> Subsurface imaging solutions